



CISMOB Policy Framework

Mobility challenges in CENTRO Region

Bucharest October 9 2017

Jorge Bandeira, University of Aveiro

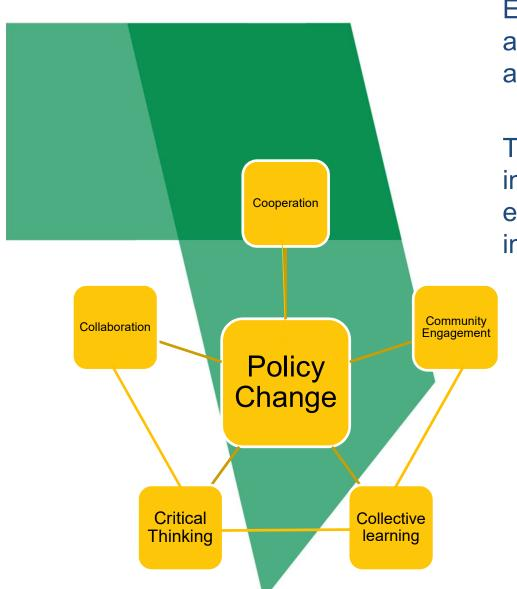




Outline

- INTERREG EUROPE
- CISMOB objectives and main vision
- Policy Instruments
- Centro Region
 - Background
 - Suggested measures to stakeholders
 - Topics for further discussion

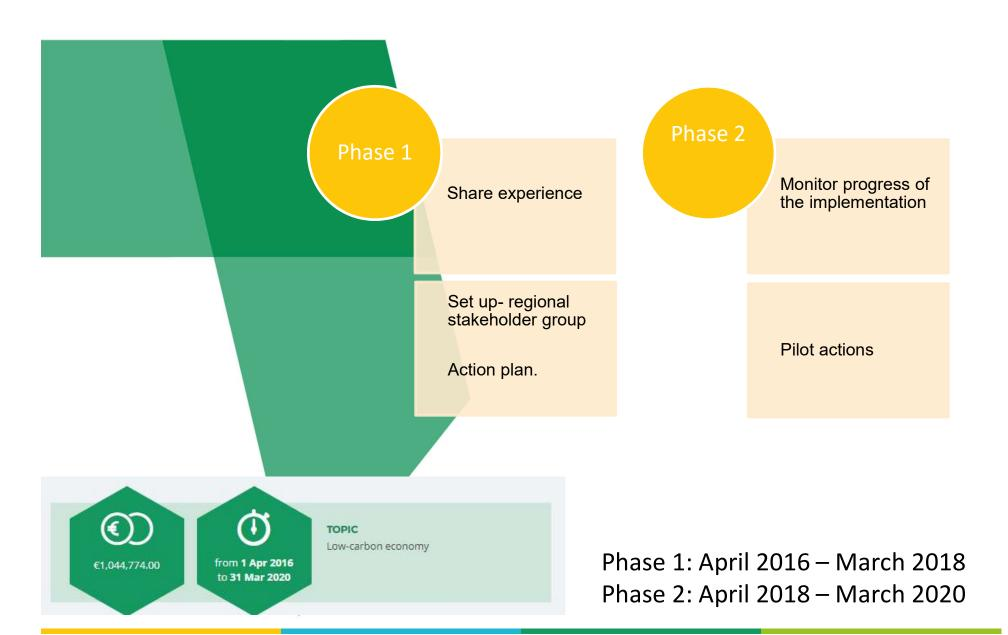
What is Interreg Europe?



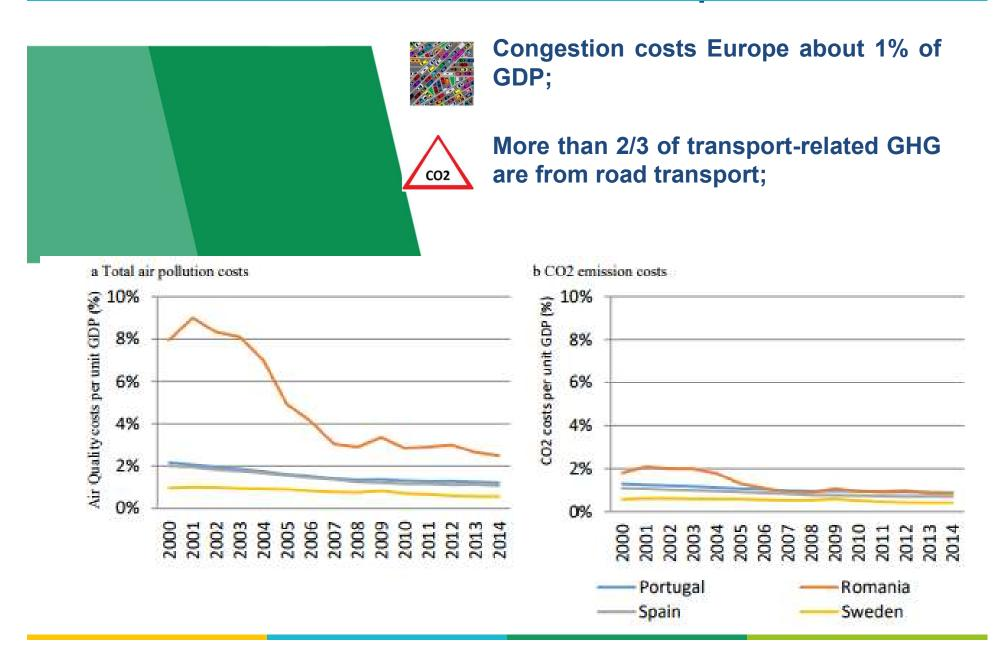
European program to help regional and local governments to develop and deliver better policy.

To ensure that government investment, and implementation efforts => integrated and sustainable impact for people and place.

Inter-regional co-operation

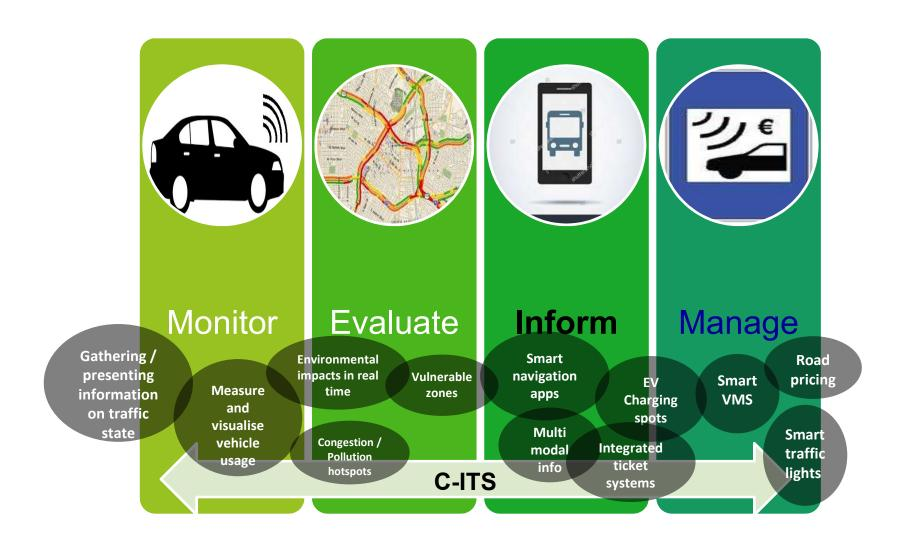


General statement of the problem



Opportunity: ICT applications





Main vision



To increase the sustainability by improving the efficiency in the use of urban transport infrastructure through ICT.





Consortium

















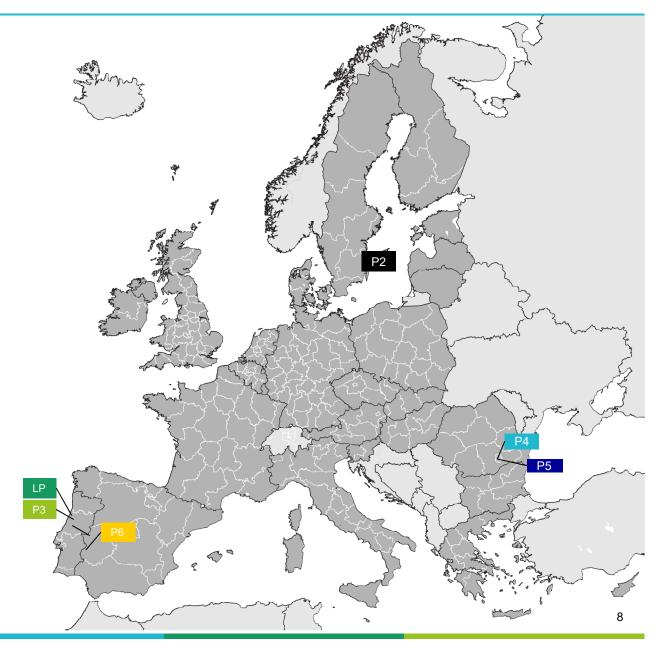












Achieving policy change





- 3 Thematic seminars
- 3 Building capacity workshops
- **12 Staff Exchange program**
- **12 Regional Stakeholder meetings**



- Baseline Assessment Report
- 12 Technical papers
- AGENDA "ICT towards low carbon and sustainable mobility a multiscale perspective"
- Best practice database
- 5 Action plans

Policy Change

Policy Instruments (PI PI2)

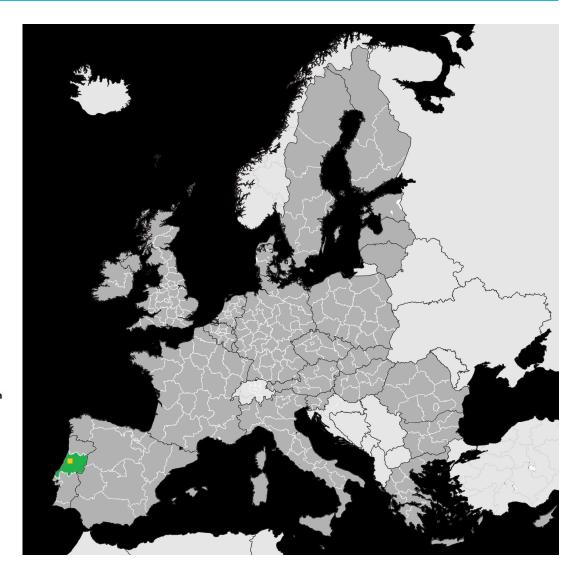




Pl1: Operational Programme for the Centro Region – Centro 2020



PI2: Sustainable Mobility Strategy for the Municipality of Águeda



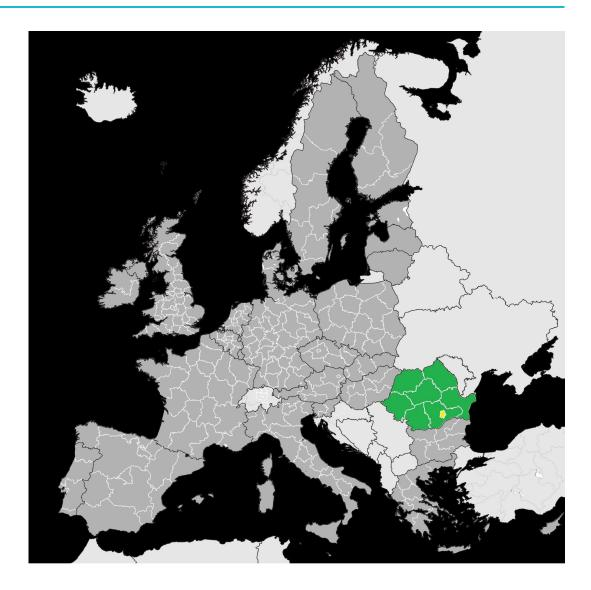
Policy Instruments (P3 P4)





PI3: BMTA policy and strategic aims

PI4: Regional Operational Programme 2014 - 2020



Policy Instruments

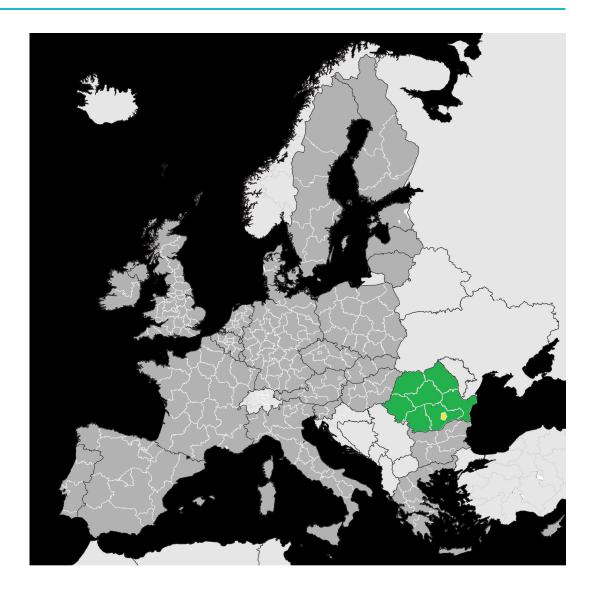




PI3: BMTA policy and strategic aims

PI4: Regional Operational Programme 2014 - 2020



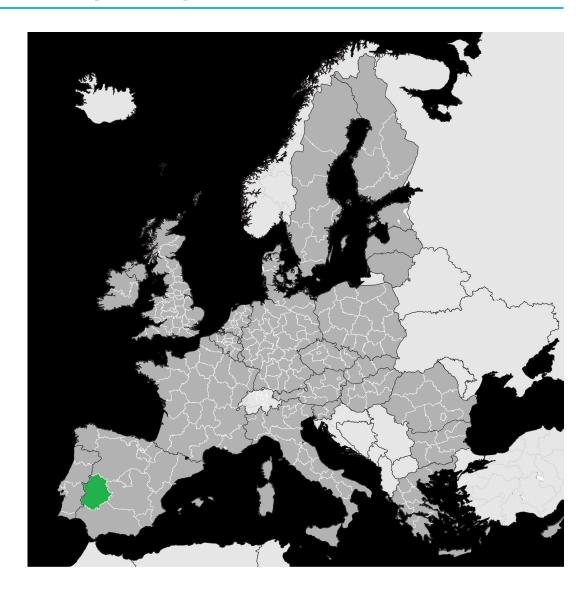


Policy Instruments (PI5)





PI5: Extremadura Operational Programme 2014 - 2020



CISMOB international events











Smart cities: How Intelligent is transport?

Stockholm SEP 2016

Explore targeted policy strategies to support the use of ICT and e-mobility

Cáceres MAR 2017 Intelligent
transport
systems
towards a low
carbon mobility

Bucharest OCT 2017

ITS

From science to policy and from policy to real world

Aveiro-Águeda MAR 2018



CENTRO REGION

MOBILITY CHALANGES AND POTENTIAL SUPPORTING MEASURES

- Background
- Suggested measures to stakeholders
- Group discussion





Background

Population: 2,3 M

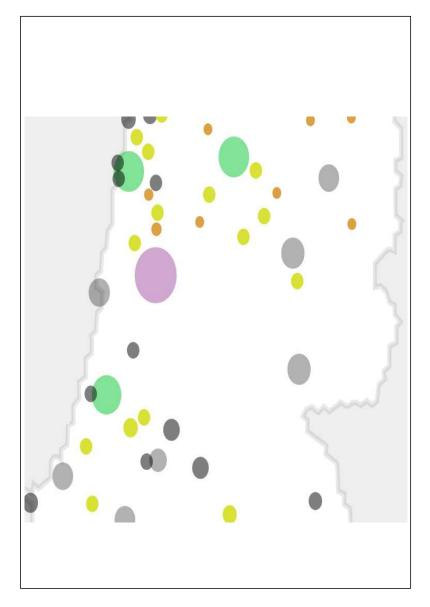
Area: 28 405 km² – 31% PT

Density: 75 inhab/km²

SUMP NUT III

Polycentric urban structure

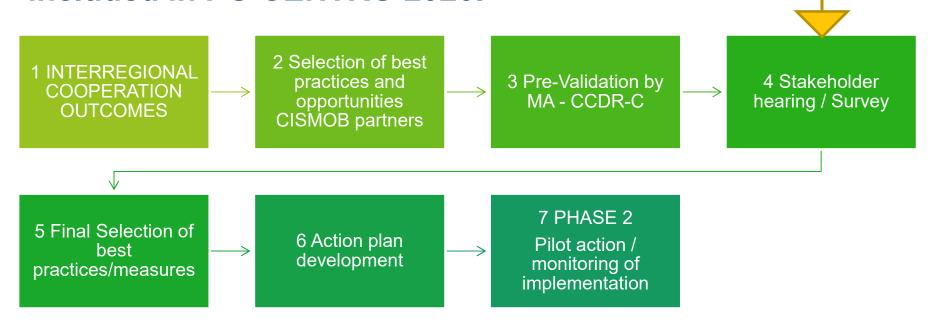
Private car used in 70% of commuting trips – 62% PT





New potencial mesures for CENTRO region action plan

CISMOB regional process for selection new areas to be included in PO CENTRO 2020.





Areas for potential intervention in CENTRO REGION

1 – Smart and Connected Mobility

- a) Early prototypes integration 5G radio, transport networks, and cloud infrastructures.
- b) Crowdsourcing urban activity patterns, traffic demand monitoring/short-term forecast
 - c) (eco) C-ITS CAVs infrastructure adaptation
- 2 Corridor management
 - a) Smart Road pricing
 - b) Intelligent regional Public transport
 - c) Automatic incident detection
- 3 ICT Electric / shared Mobility
- 4 Real-Time Transit Information Systems
- 5 Assistive Technology



Areas for potential intervention in CENTRO REGION

- 1 Smart and Connected Mobility
- a) Early prototypes integration 5G radio, transport networks, and cloud infrastructures.
- b) Crowdsourcing urban activity patterns, traffic demand monitoring/short-term forecast
 - c) (eco) C-ITS CAVs infrastructure adaptation
- 2 Corridor management
 - a) Smart Road pricing
 - b) Intelligent regional Public transport
 - c) Automatic incident detection
- 3 ICT Electric / shared Mobility
- 4 Real-Time Transit Information Systems
- 5 Assistive Technology



2 Corridor management

2b Intelligent regional Public transport

Supporting the creation of intelligent and integrated intermodal travel planning and smart/integrated ticket systems. New synergies between regional/national and local operators (win-2-win) for both users and operators.



Sveriges största biljettsamarbete

Resplus är ett biljett- och resesamarbete som binder ihop Sveriges kollektivtrafik med över 4 000 orter. Detta är möjligt tack vare en unik samverkan mellan så gott som alla Sveriges trafikföretag, som jobbar tillsammans för att göra resan så smidig och enkel som möjligt för resenären.

Samtrafiken laddar trafikdata och lägger upp hållplatser och linjer i databasen som är kopplad till nationell försäljning. De sträckor som därmed blir sökbara kan kombineras med varandra till resekedjor som innehåller olika trafikslag och flera operatörer. Resekedjorna blir försålda via ett nationellt bokningssystem och distribuerade av ett flertal webbsajter, av ombud och resebvråer.

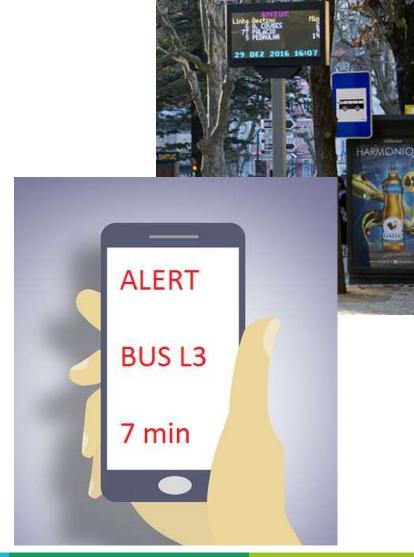
Real-Time Transit Information Systems (RTTISs)

CISMOB Interreg Europe

4a New <u>exclusive</u> investment priority / new objectives in concession agreements focused on RTTIS.



BP (RTC) in Quebec City



Your expertise Your ideas



How ICT can improve low carbon mobility?

SMART AND CONNECTED MOBILITY

- 1.2 Data exists: How can we make it public, open, secure and take advantage of it for traffic management?
- 1.3 How to put green mobility in top concerns of CAVs and C-ITS players agenda.

CORRIDORS

2.1/2 How can we engage all players and regional operators to share data, and trust in integrated ticket systems? And innovative road pricing systems?

PUBLIC ROAD TRANSPORT

4.1 Are there effective indicators of success RTTIS?





An interregional cooperation project for improving low-carbon economy policies

Project Partners

etremadura Energy Agency (ES) Municipality of Agueda (PT) University of Aveiro (PT)

Intelligent Transport Systems Romania - ITS Romania (RO)

Thank you

jorgebandeira @ua.pt

http://www.interregeurope.eu/cismob/











