

EuroVelo 8Mediterranean Route

Corporate Design for Partners









EuroVelo, the European cycle route network 10 Helsinki Tallinn Stockholm Moscow Riga enhagen Vilnius Dublin Minsk Amsterda Berlin Warsaw London Brussels Prague Bratislava Chisinau Ljubljana Zagreb Bucharest Belgrade Sarajevo Pristina Sofia Podgorica 8 Mediterranean Route Madrid 8 Mediterranean Route Athens Nicosia Valletta

The MedCycleTour (EuroVelo 8 – Mediterranean Route project) is financed by the Interreg Mediterranean Programme and aims to improve the quality of EuroVelo 8 – Mediterranean Route and develop it as a transnational touristic product.

The purpose of this manual is to ensure that EuroVelo 8 – Mediterranean Route is communicated in a uniform and coordinated manner as widely as possible. To achieve this goal, ECF has defined the different graphic features which can be used by partners (National EuroVelo Coordination Centres and Coordinators, touristic organisations, editors, service providers etc.) to communicate the route. Using these features allows the partners to enjoy the benefits of the growing awareness of EuroVelo across the continent and in turn, help to increase it further.

This guidance for partners details the recommended use of the main EuroVelo 8 – Mediterranean Route graphic features. It has been designed so that these elements can be used in the frame of your own corporate design requirements. The features covered by this manual are the following:

- Route information panels
- Pictures

For information about the use of the general EuroVelo graphic features (e.g. logo, schematic diagram) please view the separate publication: EuroVelo, Corporate Design Guidance for Partners available from www.EuroVelo.org



The route information panels for EuroVelo 8 – Mediterranean Route are based on the European recommendations for the signing of EuroVelo routes: Resolution on Road Signs and Signals, UNECE, 2009 (available from: www.unece.org) and the Manual "Signing of EuroVelo cycle routes", ECF, 2016 (available from: www.eurovelo.org/downloads/guidelines/). The EuroVelo 8 – Mediterranean Route route information panels comprise of the following components:

- 1. Background (colour, Council of Europe blue): displays a European aspect
- 2. Route number 8 (colour, white): essential for quick route identification
- 3. Council of Europe stars (colour, yellow): displays a European aspect
- 4. EuroVelo route name: Mediterranean Route
- 5. EuroVelo network name: EuroVelo or EuroVelo.com (optional, confirmation of EuroVelo route status)

Different versions












EuroVelo 8 – Mediterranean Route route information panels should be integrated into national or regional cycle route signs in the same manner as other route information panels and according to national or regional standards. There is normally no need to change the country-specific design of cycle signage (colour, shape etc.) for the incorporation of these panels.

Where there are restrictions on space, it is possible to combine the EuroVelo 8 – Mediterranean Route route information panels with other route information using the fame version (see below).

Frame version



Frame version for combined usage.



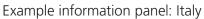
As part of the MedCycleTour project professional photo shoots of the route were undertaken. These images can be used communicating and promoting EuroVelo 8 – Mediterranean Route.

The images can be used free of charge by commercial and non-commercial partners with reference to the relevant copyright information and www.EuroVelo8.com. The pictures are available for download from the EuroVelo Flickr account: https://www.flickr.com/photos/EuroVelo.

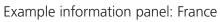
















Example map: France [detail] NICE LA LITTORALE Euro Velo 8* THE COASTAL - LA LITORANEA Saint-Laurent du-Var Cagnes sur-Mer Villeneuve Loubet de RCUITS TÉLÉCHARGEABLES www.departement06.fr Rubrique Envie d'Alpes-Maritimes → Découverte touristique → Envie de balade à vélo → « Alpes-Maritimes à Vélo » Download the circuits Circuiti scaricabili Download the circuits at www.departement06.fr Head to the section Envie d'Alpes-Maritimes → Découverte touristique → Envie de balade à vélo → "Alpes-Maritimes à Vélo" Circuiti scaricabili su www.departement06.fr Rubrica Envie d'Alpes-Maritimes → Découverte touristique → Envie de balade à vélo → "Alpes-Maritimes à Vélo"



EuroVelo 8 – Mediterranean Route, Corporate Design for Partners







Publishing credits

Publisher:

European Cyclists' Federation (ECF)

Author

European Cyclists' Federation (ECF) and the MedCycleTour Partners (see below).

Design:

Delyan Todorov

Photo credits:

Cover: Public Works Agency (Andalusian Government), Page 8: Lluis Carro,

Page 9: Vélo Loisir Provence, Tourist board Portorož, g.i.z.; Page 10: Pere Duran, Page 12: Villeneuve-Loubet,

Page 13: Public Works Agency (Andalusian Government); Page 14: Alpes-Maritimes; Page 15: Villeneuve-Loubet.

© European Cyclists' Federation (ECF) November 2017

This manual has been developed in the frame of the MedCycleTour project, co-financed through the European Regional Development Fund. The document is also available to view online: www.EuroVelo.org.

MedCycleTour Partners:

Andalusian Government – Public Works Agency (Spain), Catalonia Region (Spain), Alpes-Maritimes (France), Consorzio Oltrepò Mantovano (Italy), Friuli Venezia Giulia Region (Italy), Regional Development Center of Koper (Slovenia), Croatian National Tourism Board (Croatia), Cluster for Eco-social Innovation and Development (Croatia), Western Greece (Greece), Cyprus Tourism Organisation (Cyprus) and European Cyclists' Federation (Belgium).







Agencia de Obra Pública de la Junta de Andalucía CONSEJERÍA DE FOMENTO Y VIVIENDA















