









#### **HUPMOBILE**

# PUBLIC PARTICIPATION GIS (PPGIS) & LIFESTYLES OF RESIDENTS

Marketta Kyttä
Aalto University
School of Engineering, Department of Built Environment
1.12.2021

## TRADITIONAL WAYS TO GATHER KNOWLEDGE FROM PEOPLE



Public hearings



Interviews



**Surveys** 



**Observations** 

#### FEEDBACK FROM PEOPLE ABOUT THEIR LIVING ENVIRONMENT

Sense of community Safe Close to nature Peaceful Dog friendly Cozy



## PUBLIC PARTICIPATION GIS (PPGIS) METHODOLOGY

SoftGIS knowledge layers

HardGIS knowledge layers





#### WHY PPGIS KNOWLEDGE?

The analysis of "soft" geographical information together with "hard" GIS knowledge

TRANSACTIONAL,
PLACE-BASED
RESEARCH

NEW APPROACH TO PARTICIPATORY
PLANNING

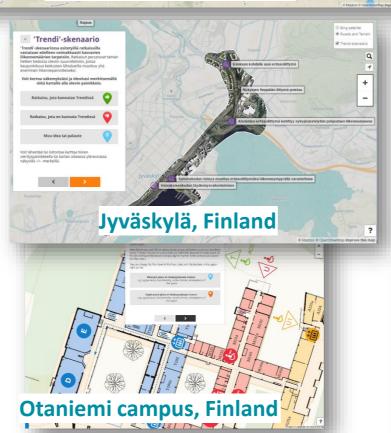
Linking the user knowledge to planning and design solutions and making large-scale participation possible


#### **EXAMPLES OF PPGIS (MAPTIONNAIRE) PROJECTS**































### MAPTIONNAIRE USE CASES

10000 + PROJECTS
35 COUNTRIES
500k + PARTICIPANTS
10 MILLION RESPONSES
200 + CUSTOMERS



# HUPMOBILE: THE IDENTIFICATION OF VARIOUS GROUPS OF URBAN DWELLERS



#### **IDENTIFICATION OF VARIOUS PERSONAS IN TURKU**


#### **PRO-SUSTAINABLE URBANITES** 23%




#### MULTIMODAL PRICE-CONSCIOUS RESIDENTS 32%



#### **TIME-CONSCIOUS SUBURBANITES**




#### **AUTO-ORIENTED RESIDENTS** 22%



#### PERCEIVED HEALTH

#### PERCEIVED QUALITY OF LIFE



PRO-SUSTAINABLE URBANITES



MULTIMODAL PRICE-CONSCIOUS RESIDENTS



AUTO-ORIENTED



TIME-CONSCIOUS SUBURBANITES

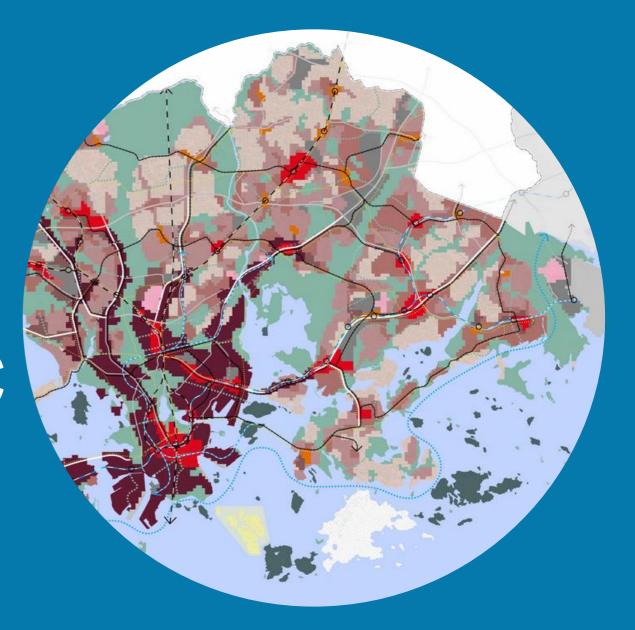


## HOW ABOUT FUTURE MOBILITY TO TURKU HARBOUR?

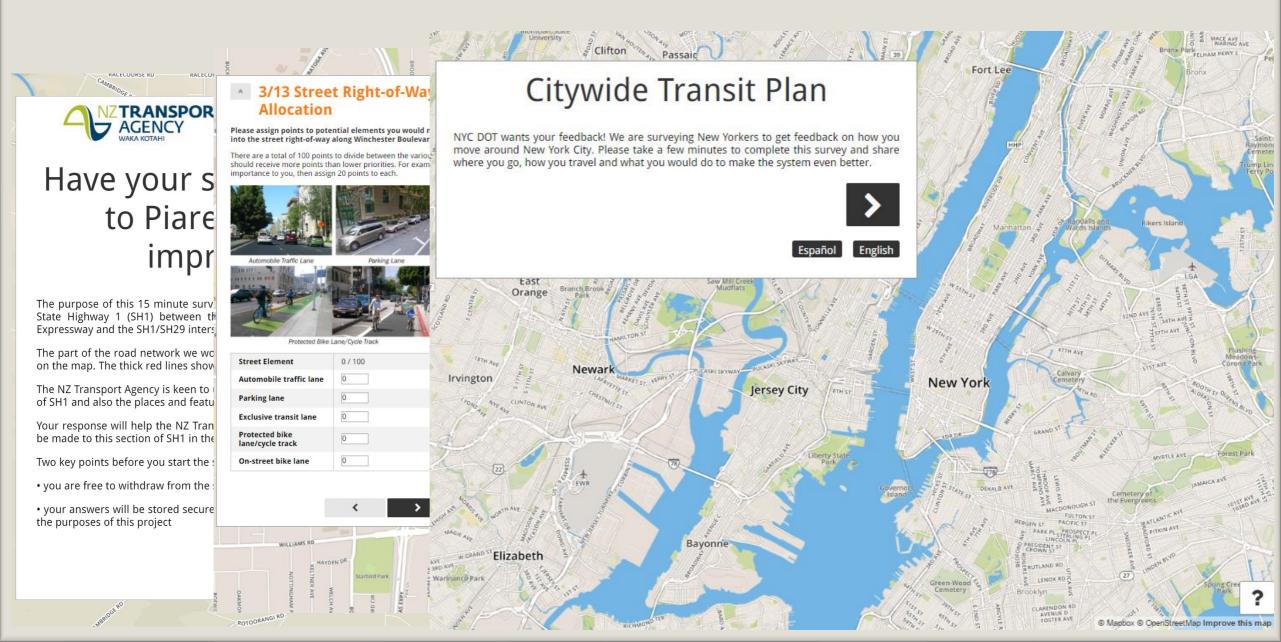
THE LIKELIHOOD FOR USING...



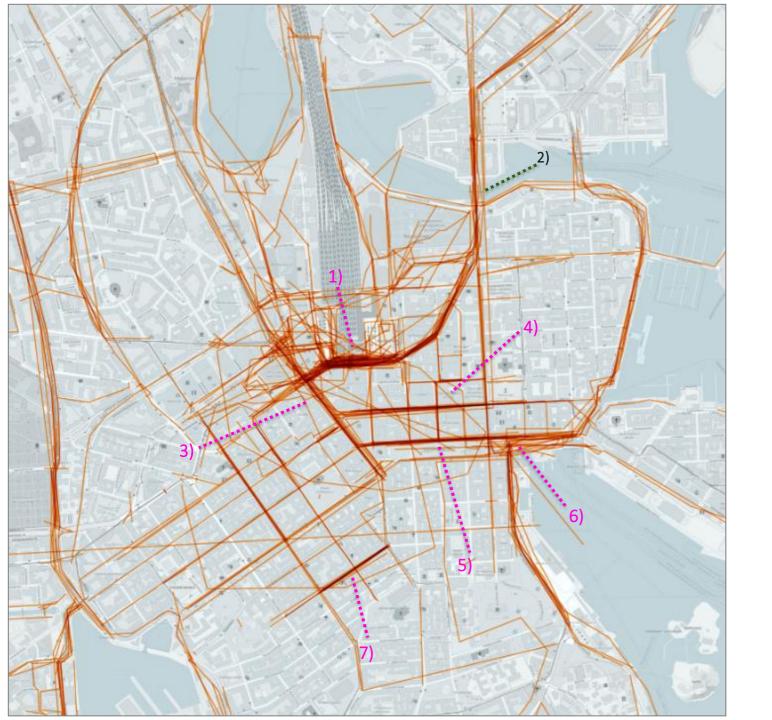
THE USE OF PPGIS
IN REAL LIFE PUBLIC
PARTICIPATION
PROJECTS



#### PARTICIPATORY TRANSPORTATION PLANNING







## ROUTES THAT SHOULD BE IMPROVED

### 858 IDEAS AND COMMENTS FROM THE PEOPLE

**Less cars** 

More plantings – trees and bushes Better separation among the transport modes

Shorter waiting time for pedestrians in traffic lights

**Broader pedestrian zones Safer walking environment** 

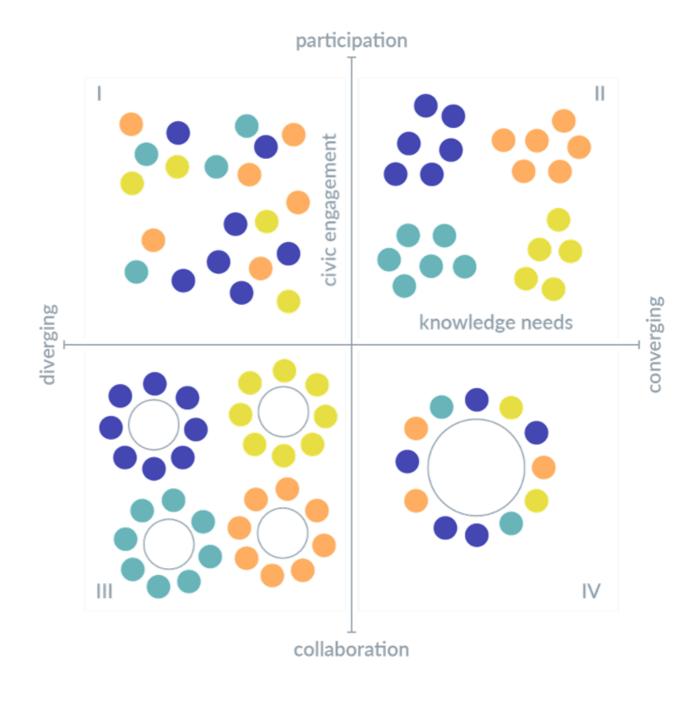
#### MORE USER CASES ...

Maptionnaire For Transportation & Mobility



# FOUR DIFFERENT TYPES OF COMMUNICATIVE ACTIONS IN URBAN PLANNING

Staffans, A. Kahila-Tani, M. & Kyttä, M. (2019) Participatory urban planning in the digital era. In Geertman, S. & Stillwell, J. (eds.) Handbook of Planning Support Science. Springer International Publishing.



## THE FLOW OF COMMUNICATIVE ACTIONS IN DIFFERENT PHASES OF PLANNING PROCESS

